Distribution and Management of Starry Stonewort (*Nitellopsis obtusa*) in Wisconsin Lakes

Midwest Aquatic Plant Management Society Conference February 25-28, 2019 Chicago, IL

Michelle Nault Statewide Lakes & Reservoir Ecologist Wisconsin Department of Natural Resources



Photo: Paul Skawinski

What is starry stonewort?

- Starry stonewort (*Nitellopsis obtusa*) is a macroalgae in the Characeae family.
- Not a vascular plant like most our aquatic plant species.
- Native to Europe & Asia; rare in portions of its range.
- First documented in St. Lawrence River in 1970s; likely transported to U.S. via international ballast water.





Non-Native Range Expansion

- Documented in lower Michigan inland lakes in the mid-2000s; Indiana in 2008.
- First documented in Wisconsin in September 2014; Minnesota in 2015.
- Currently known from Indiana, Michigan (Lower), Minnesota, New York, Ohio, Pennsylvania, Vermont, Wisconsin, and Ontario.



First Discovery of SSW in Wisconsin

- WDNR staff first discovered starry stonewort in September 2014 while conducting an aquatic plant point-intercept (PI) survey out on Little Muskego Lake, Waukesha Co.
- Verified by WDNR and the New York Botanical Garden.



Monitoring & Response Approach

- Regional SSW Monitoring (Rapid Assessment)
 - Targeted monitoring effort in southeast WI waterbodies around Little Muskego Lake
 - Monitoring consisted of rake tosses at boat launches, shoreline meanders, snorkeling, and lakewide AIS surveys
 - Heightened outreach, education and awareness of starry stonewort
- Statewide AIS & PI Monitoring



Verified SSW Populations

<u>2014</u>

Little Muskego

<u>2015</u>

- Big Muskego
- Long
- Pike
- Silver

<u>2016</u>

- Green
- Lake Michigan/Green Bay

<u>2017</u>

• Wind

<u>2018</u>

- Geneva
- Little Cedar

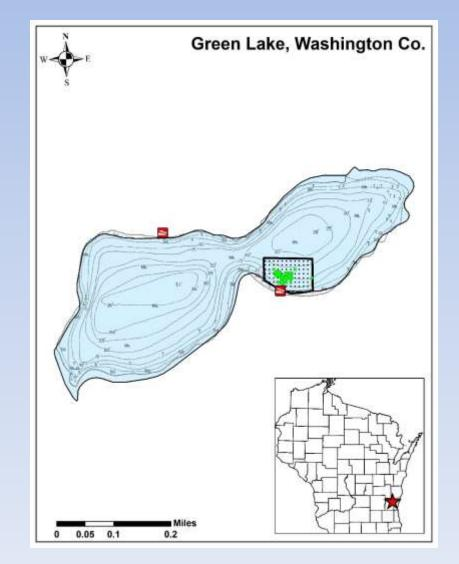


SSW Management Projects

- Green Lake, Washington Co.
 - Small-scale copper/hydrothol
 treatment within limno-barrier
- Wind Lake, Racine Co.
 - Large-scale copper/hydrothol treatments
- Little Muskego Lake, Waukesha Co.
 - Water level winter drawdown

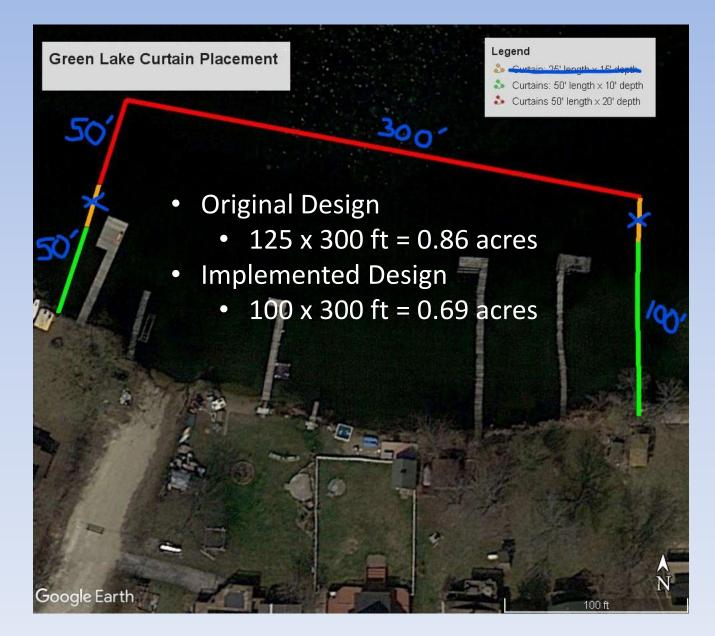


- Management Approach: Limno-barrier
- 70 acre seepage lake
- 37 feet max depth
- 17 feet mean depth
- SSW discovered in July 2016 near public boat access
- Great Lakes Restoration Initiative (GLRI) funding obtained to help support monitoring and control efforts




- Management Approach: Limno-barrier
- Localized area of SSW near public access location
- Goal: Apply herbicide within a limno-barrier to increase
 CET and SSW control efficacy
- Limno-barrier installed on September 17, 2018
- Cutrine Ultra/Hydrothol 191 treatment occurred on September 18, 2018
- Limno-barrier removed on September 27, 2018









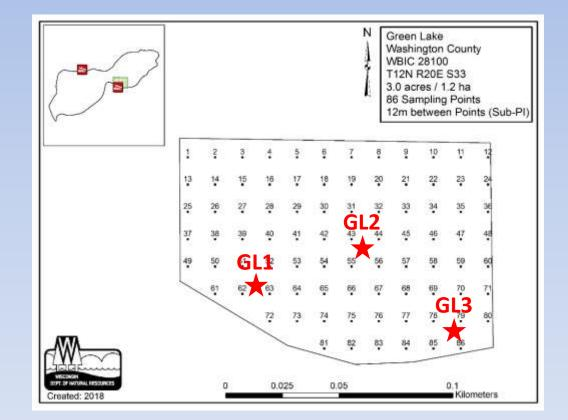


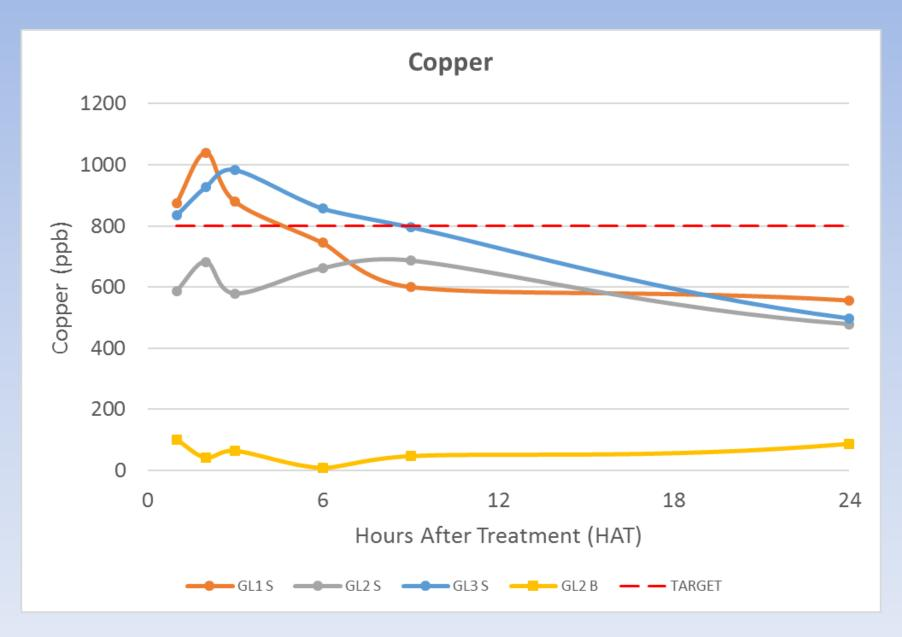






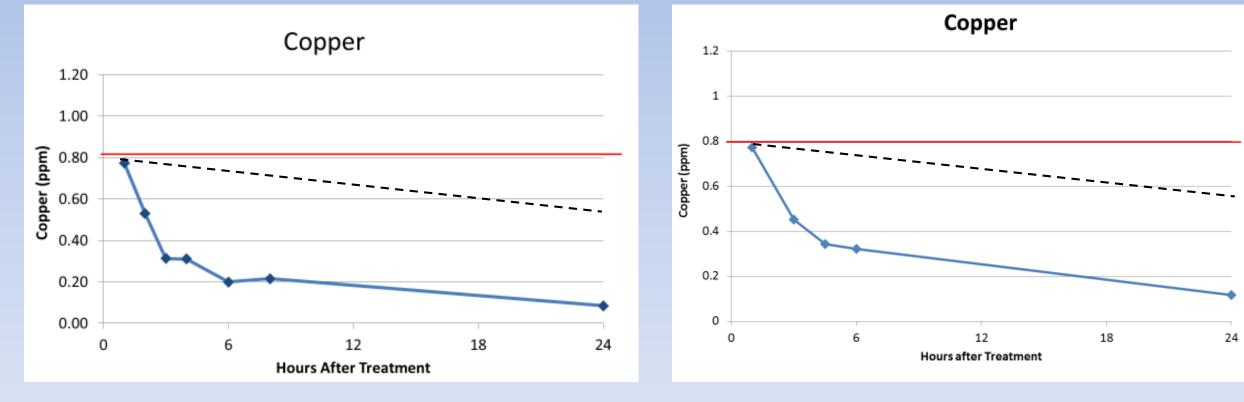
- Management Approach: Limno-barrier
- Herbicide Concentration Monitoring
 - Water samples collected at 1, 2, 3,
 6, 9, 24, 48, 72, 96, 144, & 216 HAT
 - Analyzed for copper and endothall at WI State Lab of Hygiene
- Aquatic Plant Monitoring
 - Pre- and post-treatment sub-PI plant surveys conducted within limno-barrier treatment area in June, August & October 2018
 - Lakewide PI surveys conducted annually 2016-2018

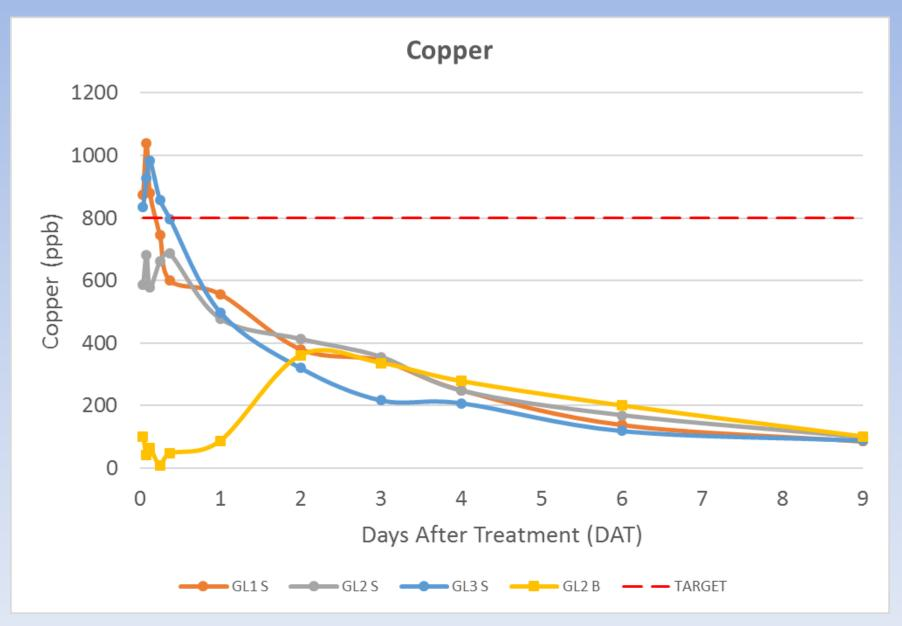


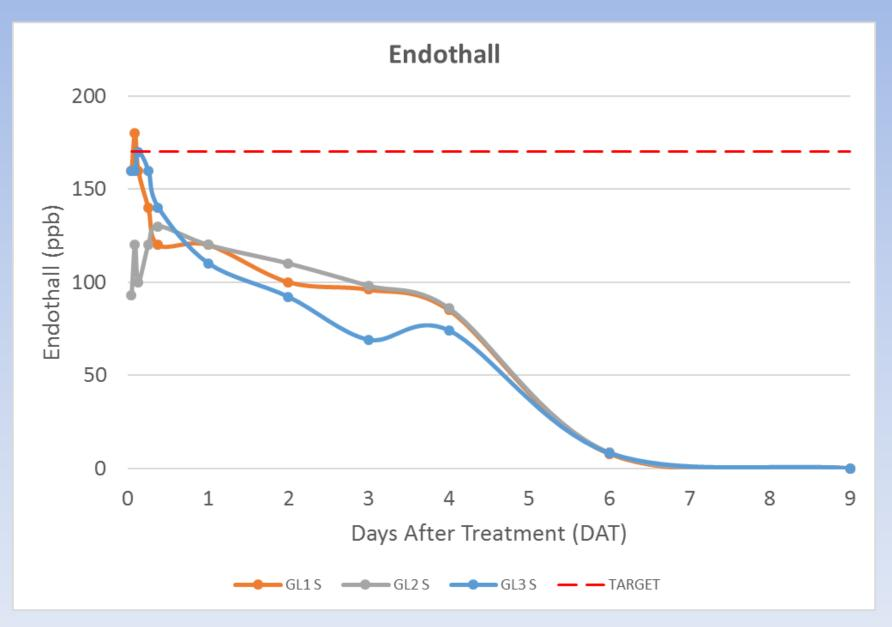


Long Lake

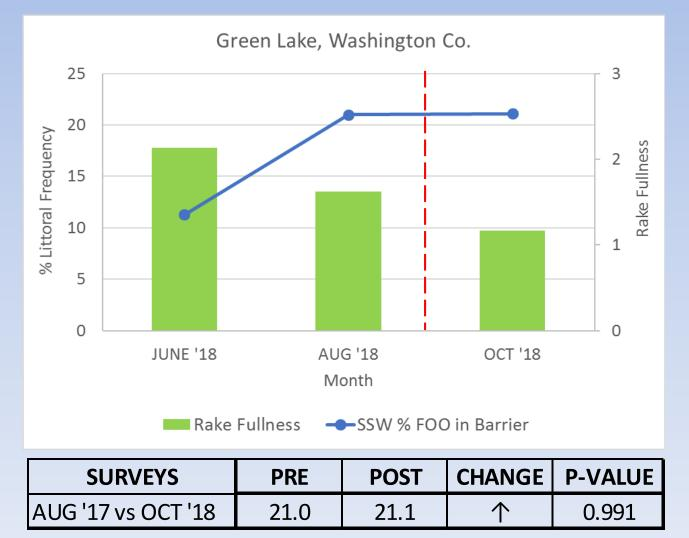
Big Muskego Lake



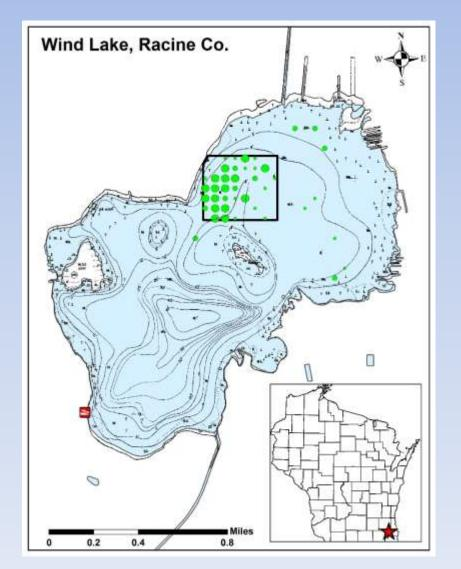




- Management Approach: Limno-barrier
- Aquatic Plant Sub-PI Monitoring
 - June '18: **11.3%**
 - August '18: **21.0%**
 - October '18: **21.1%**
- Lakewide PI Monitoring
 - 2016: **0.0%**
 - 2017: **0.7%**
 - 2018: **2.7%**



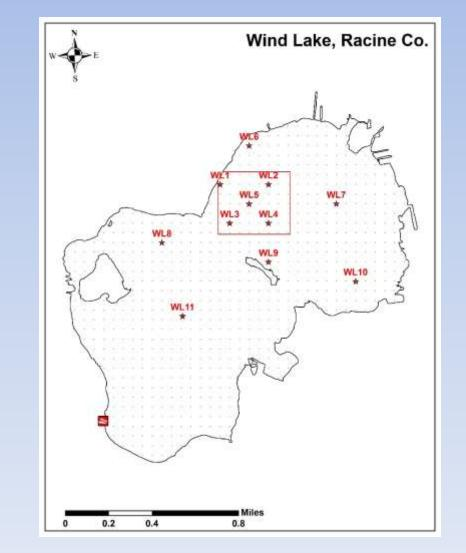
- Management Approach: Large-scale herbicide
- 919 acre drainage lake
- 47 feet max depth
- 90% muck, 5% gravel, 5% sand
- SSW discovered in August 2017
- 2017: Treated five isolated SSW patches (1 acre total) with copper/hydrothol

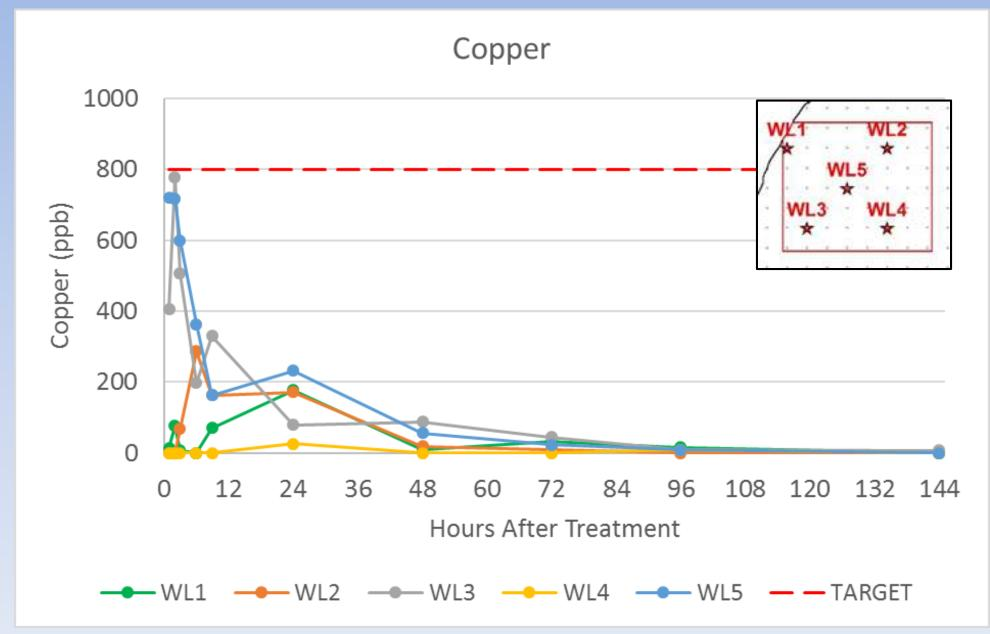


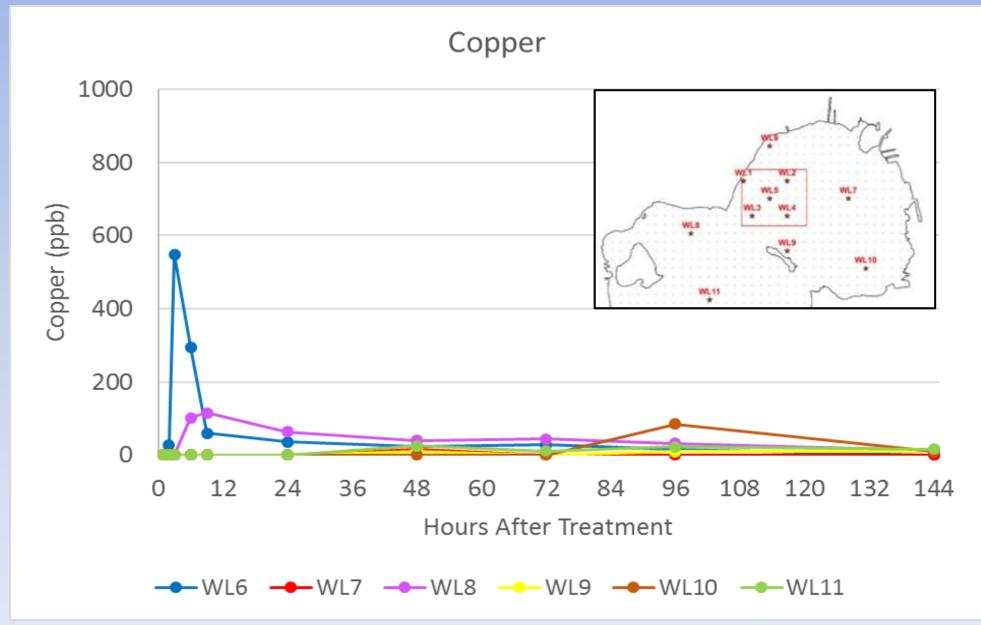
- Management Approach: Large-scale herbicide
- Large, but relatively localized population of SSW within large lake
- Goal: Apply herbicide to large established population and satellite populations to prevent spread to other areas of the lake
- Cutrine Ultra/Hydrothol 191 treatment occurred on June 20, 2018
 - 50.3 acres + 3 acres + [1 acre x 5]
- Cutrine Ultra/Hydrothol 191 treatment occurred again on July 30, 2018
 - 51.2 acres + 2.6 acres + 0.5 acre + [1 acre x 4]

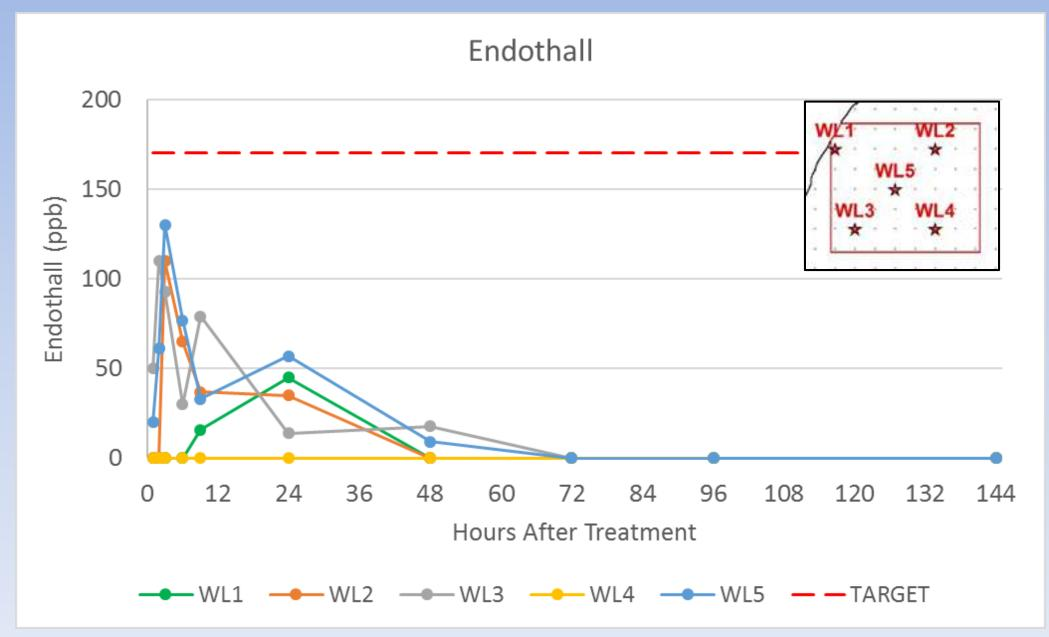


- Management Approach: Large-scale herbicide
- Herbicide Concentration
 Monitoring
 - Water samples collected at 1, 2, 3, 6, 9, 12, 24, 48, 72, 96, 144, & 216 HAT.
 - Analyzed for copper and endothall at WI State Lab of Hygiene.
- Aquatic Plant Monitoring
 - Pre- and post-treatment lakewide PI plant surveys conducted in June, July, and August 2018.







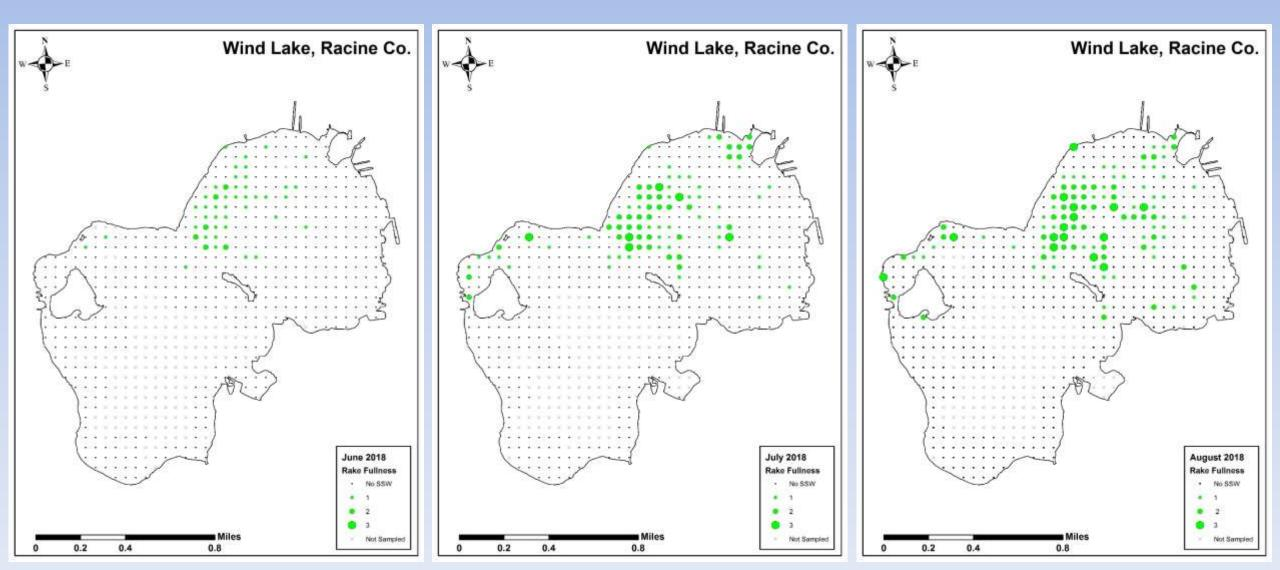


- Management Approach: Large-scale herbicide
- Aquatic Plant Pl Monitoring
 - August '17: 9.5%
 - June '18: **8.9%**
 - July '18: **15.3%**
 - August '18: 20.4%

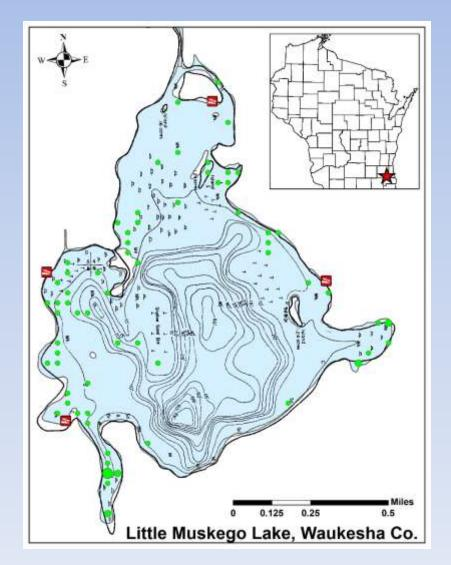
	Wind Lake, Racine Co.								
	25					3			
	02 eucy					- 2 -			
	n 15					Rake Fullness			
	% Littoral Frequency	•							
-	5								
	0	AUG '17	JUNE '18 Mor	JULY '18 nth	AUG '18	0			
			Rake Fullness	SSW % FOC)				

SURVEYS	PRE	POST	CHANGE	P-VALUE
JUNE '18 vs JULY '18	8.9	15.2	$\uparrow\uparrow$	0.0013
JULY '18 vs AUG '18	15.2	20.4	\uparrow	0.0264
JUNE '18 vs AUG '18	8.9	20.4	$\uparrow\uparrow\uparrow$	<0.001
AUG '17 vs AUG '18	9.5	20.4	$\uparrow\uparrow\uparrow$	< 0.001

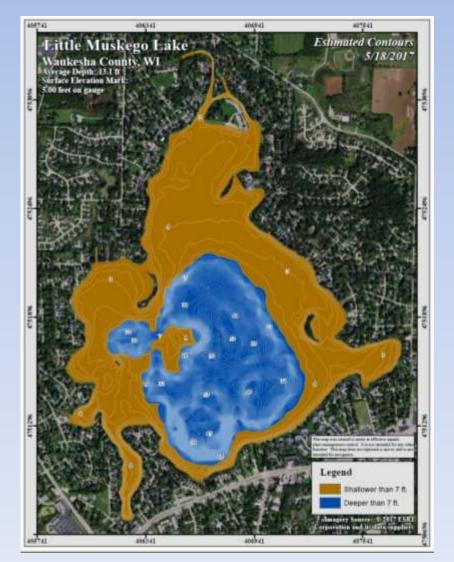
Management Approach: Large-scale herbicide



- Management Approach: Water Level Drawdown
- 470 acre drainage lake
- 65 feet max depth
- 14 feet mean depth
- 70% muck, 25% gravel, 5% sand
- SSW discovered in Sept 2014
- 2015: DASH and hand pulling
- 2016: Small-scale copper treatments in Hillview Bay





- Management Approach: Water Level Drawdown
- Start: September 5, 2017
- Goal: Water level drawdown of 7.0 ft (84 in)
- End: October 12, 2017
 - Drawdown concluded when temperature was <55°F
 - Water level drawdown of 6.2 ft (74 in) achieved
 - Weather during the drawdown
 (Sept 5 Oct 12) was ideal
- Fishery: Closed to all fishing from Nov 1 March 4, 2018



- Management Approach: Water Level Drawdown
- Post-drawdown: Two days after achieving 6.2 ft (74 in) it rained for many days
 - Pumps and siphons ran all winter in attempt to keep lake level down
 - Winter water levels ranged from (40-65 in) due to rain and groundwater discharge
- Refill: Started after ice out (April 2018) with goal of full pool by Memorial Day




















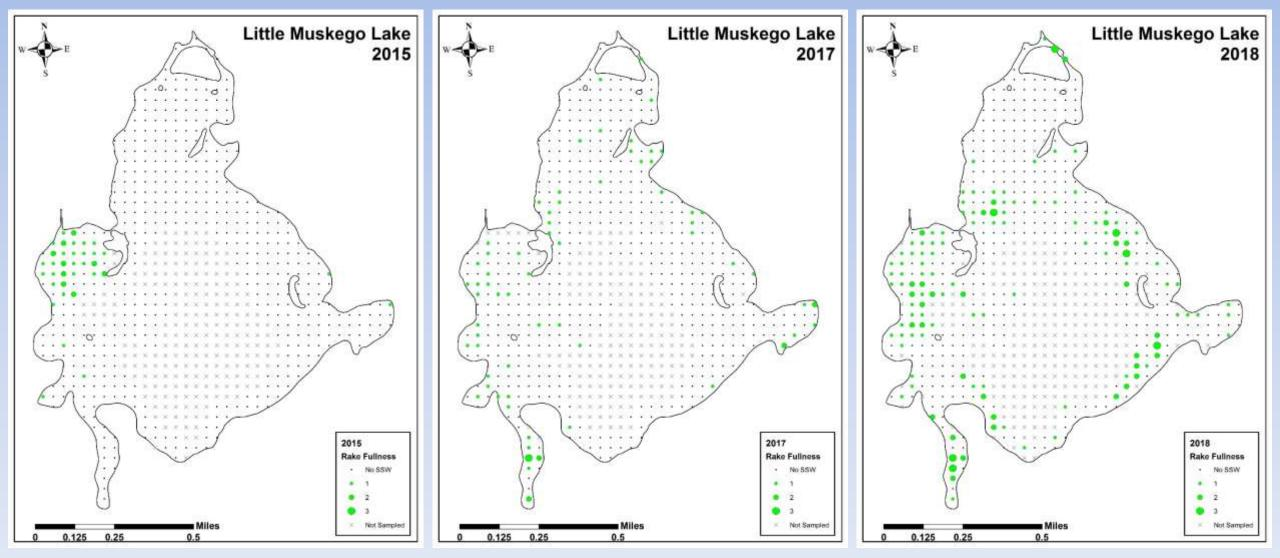
- Management Approach: Water Level Drawdown
- Aquatic Plant Monitoring
 - Lakewide PI plant surveys conducted in 2014, 2015, 2017, & 2018
 - Hillview Bay sub-PI plant surveys conducted in 2015-2018
 - Chi-square analysis of preand post-drawdown plant surveys communities at lakewide and bay-wide scales



- Management Approach: Water Level Drawdown
- Aquatic Plant Monitoring
 - Lakewide PI plant surveys
 - 2014: **1.0%**
 - 2015: **7.0%**
 - 2017: **12.5%**
 - 2018: **27.9%**
 - Hillview Bay sub-PI plant surveys
 - 2015: **58.6%**
 - 2016: **67.7%**
 - 2017: **32.4%**
 - 2018: **71.4%**
- Chi-square analysis of pre- and postdrawdown plant surveys indicate significant increase in SSW

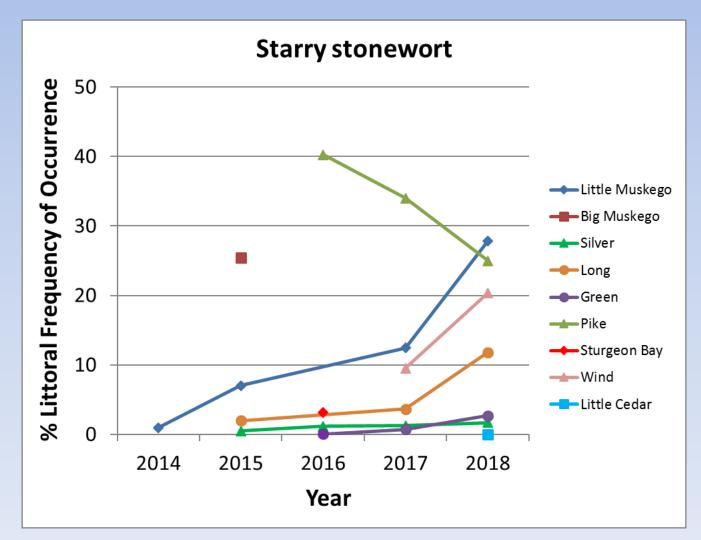
	PRE	POST		Sig.	Increase/
	[2017]	[2018]	p-value	change	Decrease
SSW	65	124	< 0.001	***	+
Wild celery	335	196	< 0.001	***	-
Chara	195	125	0.0023	**	-
Coontail	183	69	< 0.001	***	-
EWM	152	24	< 0.001	***	-
Elodea	145	10	< 0.001	***	-
Sago pondweed	134	52	< 0.001	***	-
Illinois pondweed	96	11	< 0.001	***	-
Southern naiad	54	0	< 0.001	***	-
Slender naiad	3	34	< 0.001	***	+
Fries' pondweed	1	25	< 0.001	***	+
Clasping-leaf pondweed	18	8	0.1138	n.s.	-
Water star-grass	17	11	0.4682	n.s.	-

Management Approach: Water Level Drawdown



Lakewide SSW Monitoring

SSW littoral % frequency of occurrence has ranged from 0 – 40%



Next steps

- Prevent the further spread of starry stonewort.
- Search for starry stonewort at nearby suitable lakes.
- Assess SSW populations at newly discovered sites to help guide appropriate management.
- If management occurs, collect quantitative pre- and posttreatment data to assess efficacy and longevity of control.
- Conduct lakewide monitoring of SSW populations over time to better understand long-term impacts.
- Work collaboratively with other states and partners to learn and adaptively manage SSW.
- Work collectively to better understand ecologic and economic impacts of SSW – current largely unknown and not many science based studies.



Acknowledgements

Aron & Associates **Marine Biochemists** Lake & Pond Solutions Co. **Onterra LLC SEWRPC Chelsey Blanke** Heidi Bunk **Jake Dickmann Craig Helker Maureen Ferry Andrew Karleigh**

Ken Karol **Amy Kretlow Michaela Kromrey** Ali Mikulyuk **Kyle Mosel Justin Poinsatte** Paul Skawinski **Brad Steckart Scott Van Egeren Bob Wakeman**

Questions?



michelle.nault@wisconsin.gov 608-513-4587